

Approximate travel time (by car)

Matsuyan	na — Oz	zu— Uwa	jima , . Sukur	no	-40mins	-Tatsukushi	—Cape—	Shimanto	Kochi
City	Ci	ty Ci	ty City	30mins	s 35n	nins	Ashizuri	City	City
	30mins	30mins	80mins	LK	ashiwajima-	30m	nins 60n	nins 10)5mins

Plane

[Ehime Prefecture]

Matsuyama Airport

to/from Haneda Airport 1 hour 25 mins to/from Narita Airport 1 hour 30 mins to/from Chubu Centrair 1 hour International Airport to/from Osaka Itami Airport 50 mins to/from Fukuoka Airport 1 hour to/from Kagoshima Airport 1 hour to/from Naha Airport 2 hour to/from Taipei, Taiwan 1 hour 50 mins to/from Seoul, South Korea 2 hour to/from Busan, South Korea 1 hour 50 mins

[Kochi Prefecture]

Kochi Ryoma Airport

to/from Haneda Airport 1 hour 30 mins to/from Narita Airport 1 hour 30 mins to/from Prefectural 1 hour Nagoya Airport to/from Chubu Centrair 55 mins International Airport to/from Osaka Itami 50 mins Airport to/from Fukuoka Airport 50 mins

[Kagawa Prefecture]

Takamatsu Airport

to/from Haneda Airport 1 hour 15 mins to/from Narita Airport 1 hour 25 mins to/from Naha Airport 2 hour to/from Seoul, 2 hour 30 mins South Korea to/from Shanghai, China 2 hour 45 mins to/from Hong Kong, China 4 hour 25 mins to/from Taipei, Taiwan 1 hour 50 mins to/from Taichung, Taiwan 3 hour 20 mins

J R (Japan Rail)

to/from Taipei, Taiwan 2 hour 20 mins

To Uwajima City

About 6 hours

Uwajima Sta.

To Shimanto City

Nakamura Sta.

to/from Okayama Station About 4 hours and 20 minutes to/from Matsuyama Station About 1 hours and 20 minutes to/from Matsuyama Station to/from Osaka Station About 6 hours and 20 minutes

to/from Okayama Station About 4 hours

to/from Kochi Station About 1 hours and 50 minutes to/from Kochi Station to/from Osaka Station





The tourist route from Uwajima in southwestern Shikoku to Shimanto via Cape Ashizuri is called the "C-Route."

SHIKOKU C ROUTE

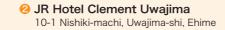


Uwakai area

Located in the southwestern part of Ehime Prefecture, Uwajima is also famous for its mandarin oranges, pearls, and aquaculture. You can enjoy a variety of seafood dishes, including the local dish, sea bream rice.



- Shinju Kaikan Highway Restaurant Uwajima 3-58 Takagushi, Uwajima-shi, Ehime
- 3 Japanese garden Nanrakuen 1813 Chikaie-ko, Tsushima-cho, Uwajima-shi, Ehime



4 Shiden Kai Exhibition Hall 5688 Misho Hirajo, Ainan-cho, Minamiuwa-gun, Ehime





At Cape Ashizuri, you can see the tide of the Kuroshio Current as it reaches its first shore in Japan. The horizon in the distance appears curved, giving you a real sense of the roundness of the Earth.

C-Route member facilities

C-Route member facilities

- 6 Tatsukushi Cruise Ship 19-10 Tatsukushi, Tosashimizu-shi, Kochi
- Ashizuri Aquarium Satoumi 4032 Misaki, Tosashimizu-shi, Kochi
- Ashizuri Kokusai Hotel 662 Ashizurimisaki, Tosashimizu-shi, Kochi
- 6 Ashizuri Underwater Observation Tower 4124-1 Misaki, Tosashimizu-shi, Kochi
- 8 Ashizuri Sunnyside Hotel 19-2 Matsuo, Tosashimizu-shi, Kochi
- Motel Ashizurien 478-5 Ashizurimisaki, Tosashimizu-shi, Kochi









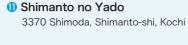


Shimanto area

The Shimanto River basin is where the clear waters of the Shimanto River flow. Thanks to the river's bounty, you can enjoy gourmet foods such as wild eel, freshwater prawns, and mitten crab. Activities on the Shimanto River are also popular.







- (8) The Shimanto River Houseboat Cruising Service Nattoku 846-1 Tadenokawa, Shimanto-shi, Kochi



C-Route member facilities

New Royal Hotel Shimanto 26 Nakamura Koshomachi, Shimanto-shi, Kochi

Yuing Shimanto 514-14 Higashionaro, Shimanto-cho, Takaoka-gun, Kochi





Surrounding tourist information

The C-Route, the tourist route from Uwajima to Cape Ashizuri and Shimanto, is full of sights!

A Dragonfly Nature Park



In the park, rich in natural beauty, walking paths are provided, where you can see rare species of dragonflies alongside flowers of the four seasons

B John Manjiro Museum



The exhibition showcases the activities of John Manjirō, who traveled to America in the late Edo period, along with his contributions in

Kashiwajima



Kashiwajima Island is located in the southwestern part of Kochi Prefecture. You can enjoy diving and sea kayaking in the beautiful

0 Ryugushi Coast



It is an eroded plateau made of sandstone from about 20 million years ago, where mysterious rocks and landscapes created by nature spread out.

E The townscape of Iwamatsu



It is a traditional townscape that retains the atmosphere of the Edo period and is designated as an mportant Preservation District for Groups of Historic Buildings

F Yusu Mizugaura Terraced Fields



They are terraced fields constructed by stacking stone walls on a steep slope. They are like a staircase leading to heaven

G




It is an experience where you walk on the seabed and observe abundant marine life. No license is required, and even those who cannot swim car

Uwajima Bullfighting



egular tournaments are held four times a year, where you can witness massive bulls weighing over one ton clash with each other.



from Uwajima City. Ehime Prefecture, where slices of raw tai (sea bream) are placed on rice and served with broth. You can enjoy the fresh